

Online Letter of Map Change (LOMC)Tutorial-Amendments

June 2013





Welcome to the Online LOMC Tutorial for Amendments

What's in this Tutorial

Background: Flood Maps and LOMCs

Online LOMC

Types of Amendments

Log in and Register

Start & Complete an Amendment Application, Step-by-Step

Upload Supporting Documents

Make a Payment

Check Status

Additional Features of Online LOMC



What's in this Tutorial

In this tutorial you will find:

- Information about LOMCs and what you may need to apply for one
- A step-by-step guide through the online application process to complete an Amendment request
- Customer service contact information and where you can get additional help

If you want to know more about submitting a Revision request, see: <u>fema.gov/online-lomc</u>





Background: Flood Maps

- Flood maps, or Flood Insurance Rate Maps (FIRMs), are community maps that display high-risk floodplains, specifically:
 - Special Flood Hazard Areas (SFHAs)
 - Risk premium zones
- FEMA determines flood zones in consultation with communities, states, and other stakeholders
- SFHAs are land areas at high risk for flooding
 - A home located within a SFHA has a 26 percent chance of suffering flood damage during the term of a 30-year mortgage
- FIRMs show flood risk zones and their boundaries, and may also show floodways and Base Flood Elevations (BFEs)





Background: What Is a LOMC?

What is a LOMC?

- A LOMC is a letter that reflects an official Amendment or Revision to an effective FIRM
- To get a property removed from a SFHA, FEMA must issue a LOMC





Background: Why a LOMC?

Why would you want a LOMC?

- Property owners or lessees within SFHAs who have mortgages from a federally backed mortgage lender are required to purchase flood insurance
- If a LOMC is granted, property owners or lessees may be eligible for lower flood insurance premiums, or the option to not purchase flood insurance





Introducing Online LOMC

- Use Online LOMC to request Amendments or Revisions
- Online LOMC may be used to request LOMCs in place of the MT-EZ, MT-1 or MT-2 paper forms
- Online LOMC does not shorten FEMA's time to make a determination
 - Determinations will be made within 60 days of a completed Amendments request and 90 days of a Revisions request
 - Requests are considered 'complete' after FEMA has received all requested data and payment has been approved





Introducing Online LOMC

- Anyone can use the Online LOMC!
 - Home or property owners, or lessees
 - Professional Surveyors
 - Professional Engineers
 - Other representatives of the property owner or lessee

Access Online LOMC: <u>www.fema.gov/online-lomc</u>, <u>www.hazards.fema.gov</u>, or <u>www.hazards.fema.gov/femaportal/onlinelomc/signin</u>



Benefits of Submitting a LOMC Online

Why is Online LOMC better than filing by mail?

- Submit, pay, and upload supporting documentation for all LOMC requests through one single online platform
- Save information online and finish applying at your convenience
- Easily apply with the clear and intuitive
- Manage multiple LOMC requests with one login
- Check their application status in real-time
- Efficiently communicate with LOMC processing staff





Which one is right for me, a map Amendment or Revision?

There are two basic categories of LOMCs: Amendments and Revisions

Submit an Amendment request if: Submit a Revision request if: You are applying for a <u>LOMA, CLOMA</u>, You are applying for a <u>LOMR or</u> LOMR-F, or CLOMR-F **CLOMR** • You would have completed the MT-EZ You would have completed the MT-2 or MT-1 paper forms if submitting by paper form if submitting by mail You are requesting revisions to mail effective FIS reports or FIRMs Your request pertains to a small area of • high ground (a property or structure) located within a SFHA or the placement of fill on a property You are a homeowner or lessee, developer, or community official, or acting on behalf of one



Types of Amendments

Use the Online LOMC to submit an Amendment (MT-EZ, MT-1)

Types of LOMAs	Description
Letter of Map	Typically, a LOMA is issued when the scale of the FIRM does not
Amendment	allow for small areas of natural high ground to be shown outside
(LOMA)	the SFHA
Conditional Letter	A letter from FEMA stating a proposed structure that is not to be
of Map Amendment	elevated by fill (natural grade) would not be inundated by the base
(CLOMA)	flood if built as proposed
Letter of Map	A LOMR-F is similar to a LOMA, but instead of being based on
Revision based on	natural ground elevations, the property or structure has been
Fill (LOMR-F)	elevated by fill in order to elevate it above the flood elevation
Conditional Letter	A letter from FEMA stating a parcel of land or proposed structure
of Map Revision	that will be elevated by fill would not be inundated by the base
based on Fill	flood if fill is placed on the parcel as proposed or the structure is
(CLOMR-F)	built as proposed

To access the training presentation demonstrating how to submit an Online LOMC Revision (LOMR, CLOMR) see <u>www.fema.gov/online-lomc</u>





What else do you need?

Additional forms may be required to complete an Amendment Application

Additional requirements	Where you can find it
Elevation Form or Existing Elevation Certificate*	Within Online LOMC application or on fema.gov
FIRM Panel or FIRMette	MSC store: msc.fema.gov
(A) Subdivision Plat Map or (B) Property Deed with Tax Assessor's map or other suitable map	County/Parish Clerk, Recorder, or Registrar of Deeds for your Community
ESA Compliance Documentation	Contact the National Marine Fishery Service, U.S. Fish and Wildlife Service, State Wildlife Agency Office, or Independent Biologist

*If an NFIP Elevation Certificate has already been completed for the property, it may be submitted in lieu of the Elevation Form. Check with your community to see if an Elevation Certificate is already on file for your property or structure.

Scan, upload, and submit these forms via Online LOMC





eLOMA vs. Online LOMC

eLOMA is web-based application that provides licensed land surveyors and professional engineers with a system to submit simple LOMA requests to FEMA

- $_{\odot}$ Only for a sub-set of LOMA requests
- Generates a determination from FEMA in minutes
- Must be a Licensed Professional to use
- $_{\odot}$ For more information on eLOMA, visit this <u>FAQ</u>

What's the difference?

- Only licensed surveyors and engineers can submit a LOMA request through eLOMA, but anyone can use Online LOMC
- eLOMA only accepts the most basic LOMA requests and the determination is made automatically with standard checks, instead of lengthier manual review





Online LOMC Walk-Through for Amendments

The following screens show the step-by-step process of submitting a LOMC through the Online LOMC





Log-in Page

- Key Features: FAQ, Help, Contact FMIX
- By clicking 'Contact FMIX,' the FMIX website opens in a separate window:

https://www.floodmaps.fe ma.gov/fhm/fmx_main.ht ml

A Letter of Map Change (LOMC) is a letter which reflects an official change to an effective Flood Insurance Rate Map (FIRM). LOMCS are issued in response to a request of FEMA to revise or amend its effective flood map to remove a property or reflect changed flooding conditions on the effective map. Read More	Contact FMIX FAQ He
What is a Letter of Map Change (LOMC)? Sign A Letter of Map Change (LOMC) is a letter which reflects an official change to an effective Flood Em Insurance Rate Map (FIRM). LOMCS are issued in response to a request of FEMA to revise or amend its effective flood map to remove a property or reflect changed flooding conditions on the effective map. Read More Past	n to Online LOMC
A Letter of Map Change (LOMC) is a letter which reflects an official change to an effective Flood Insurance Rate Map (FIRM). LOMCS are issued in response to a request of FEMA to revise or amend its effective flood map to remove a property or reflect changed flooding conditions on the effective map. Read More	n to Online LOMC
A Letter of Map Change (ECM) is a letter which reflects an official change to an effective field Insurance Rate Map (FIXM). LONCS are issued in response to a request of FEMA to revise or amend its effective flood map to remove a property or reflect changed flooding conditions on the effective map. <u>Read More</u>	
Pase A More	ail Address
	sword (Forgot Password?)
What is the Online LOMC site?	Sign In
he Online LOMC web application allows home owners or their designated representatives to easily aquest a Letter of Map Change (LOMC). Use this site if your property was inadvertently included in	w User? Click here to Sign Up!
a flood zone, or if the addition of fill elevated your property so that it is above the flood zone. All er Read More	

<u>Warning Disclaimer</u>: You are entering an Official United States Government System, which may be used only for authorized purposes. Individuals using this computer system without authority, or in excess of their authority, are subject to having all of their activities on this system monitoring to alw enforcement fiscals. If such monitoring reveals possible evidence of criminal activity, system personnel may provide the evidence of such monitoring to alw enforcement officials.

Certain documents require a plug-in. To download plug-in for Adobe Acrobat Reader click here and/or Microsoft Word click here

DHS FEMA.gov Privacy Policy Accessibility Site Help Contact Us





New User Registration

New users must register before starting Online LOMC

ONLINET, LOMC			FEMA	
Online Letter of Map Change			Contact FMIX FAQ Help	
Sign Up	(2			
First Name			Sign In to Online LOMC	
Last Name Email Address	Password Requirements Alphanumeric 	Flood	Email Address	
New Password	 Minimum 8 characters in length 	r amend ffective		
Confirm Password	 At least one number 	nective		
Challenge Question #1 Answer #1	(0123456789) and one special character		Password (Forgot Password?)	
Please select challenge question	from the following: ! @ # \$ % ^ & * () _ =			
Challenge Question #2 Answer #2	+~<>			
Please select challenge question			Sign In	
Challenge Question #3 Answer #3	A notification with instructions on how to		Sign in	
Please select challenge question	access your account will be sent to the email address provided on this	easily	New User? Click here to Sign Up!	All
0909/000	Sign up page after you click "Submit".	luded in e.	All information is protected and	information
		··· (encrypted from unauthorized	mornation
Type the text Privacy & Terms of CAPTCHA" Privacy & Terms of CAPTCHA"			disclosure 🔒	is encrypted
Submit Cancel				is enerypted
Subint				and
				protected
				protected



New User Registration

Online Letter of Map Change

A	Please	fix the	following	errors:

• Email Address is an invalid email address. Enter the Email Address in the proper format (e.g. BobSmith@yahoo.com).

Sign Up

- · New Password is a required field.
- · Confirm Password is a required field.
- Type the two words is a required field.

First Name	Thomas	
Last Name	Jefferson	Password Requirements
Email Address	thomas.jefferson@yaho	Alphanumeric
New Password		Minimum 8
Confirm Password		characters in lengthAt least one number
Challenge Question #1	Answer #1	(0123456789) and one special character
What city were you born in?	 Shadwell, VA 	from the following: !
Challenge Question #2	Answer #2	@ # \$ % ^ & * () _ = + ~ < >
What award are you proudest of?	 Author of Declaration o 	
Challenge Question #3	Answer #3	A notification with
What is your favorite hobby or pasti	me? 💌 Writing	instructions on how to access your account will
Type the text Privacy & Terms	CAPICHA read books.	be sent to the email address provided on this Sign up page after you click "Submit".

Certain documents require a plug-in. To download plug-in for Adobe Acrobat Reader click here and/or Microsoft Word click here.

DHS FEMA.gov Privacy Policy Accessibility Site Help Contact Us

An error message will display if there is missing or improper information

The email address entered here will be used for all official communication (i.e. a request for more information, notification of a determination on your application)



New User Registration

q	uestions	
		X
	0-E I - M	Contact FMIX F
	Online Letter of Map Change	
	Sion the	
First Name		
Last Name		Password Requirements
Email Address		Alphanumeric Minimum 8 characters in
New Password		 At least two of the ron-alphabetic
Confirm Password	Answer #1	characters: #123456789 1 <> 0 # \$ % ^ 8 * () _
Challenge Question #1 Please select challenge guestion	Answer # 1	
In which department did you first wor What award are you proudest of?	Answer #2	A notification with instructions on how to
What car do you wish you owned? What city were you born in?		access your account will
What did you do on your first job? What is the nickname of your sibling?	Answer#3	be sent to the email address provided on this
What is your astrological sign? What is your father middle name?		Sign up page after you click "Submit".
What is your favorite beverage? What is your favorite board game?	h	
What is your favorite dessert? What is your favorite food?		
What is your favorite game or sport? What is your favorite hobby or pastin	na?	
What is your favorite movie? What is your favorite musical band?		
What is your favorite pizza topping?		
What is your favorite restaurant? What is your favorite song? What is your favorite song?		

Please fix the following error • Email Address is an invalid email • New Password is a required field. • Confirm Password is a required field • Type the two words is a required fi	address. Ente Id.	Sign Up the Email Address in the pro	per format (e.g. BobSmith@yahoo.com)
First Name Last Name Email Address New Password	Thomas Jeffersor thomas.j	n efferson@yaho	Password Requirements • Alphanumeric • Minimum 8
Confirm Password Challenge Question #1 What city were you born in? Challenge Question #2 What award are you proudest of?		Answer #1 Shadwell, VA Answer #2 Author of Declaration o	characters in length • At least one number (0123455789) and one special characte from the following: ! $@ \# $ \% \land \& * ()_=$ + $\sim <>$
Challenge Question #3 What is your favorite hobby or par		Answer #3 Writing	A notification with instructions on how to access your account will be sent to the email address provided on this Sign up page after you click "Submit".

Certain documents require a plug-in. To download plug-in for Adobe Acrobat Reader click here and/or Microsoft Word click here

DHS FEMA.gov Privacy Policy Accessibility Site Help Contact Us

Enter the letters or symbols for account validation – punctuation and capitalization matter





Activation Code

After you create an account, the system will send you an email with an access code

ONLINE LOMG		🌮 FI	EMA
	Contact FMI	X FAQ	Help
	Online Letter of Map Change		
	Sign Up Confirmation Your account has been created. An email has been sent to you with an activation code. Return to Sign In		
Certain documents require a plug-in.	o download plug-in for Adobe Acrobat Reader click here and/or Microsoft Word click here.		
DHS F	EMA.gov Privacy Policy Accessibility Site Help Contact Us		





Retrieve the Activation Code

- Check the email address you used when creating your account
- Email will contain a subject 'Online LOMC account created'
- From <u>no-reply@riskmapcds.com</u>

Online LOMC account created no-reply@riskmapcds.com
Sent: Tue 12/11/2012 4:17 PM To:
An account has been created for:
The Activation Code listed below will be needed to activate your account the first time you sign in to the Online LOMC Web application.
Activation Code: 63429610
To return to the Sign In screen, click on the following link or copy and paste the link into the address bar of your browser:
https://mip006d.msc.fema.gov/femaportal/onlinelomc/signin
This message has been generated automatically. Please do not reply to this message.





Enter the Activation Code

- Return to the Log-in screen, enter your email address and password
- The first time you log in, the system will prompt you to enter the activation code
- If you cannot find the activation code, you may request a new code



Enter your Activation Code,



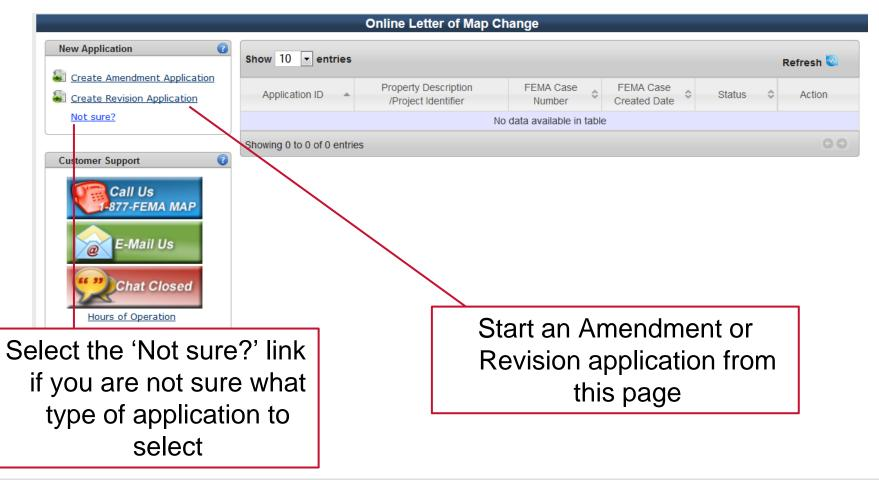
Customer Support

ONLINET	Contact FMIX FAQ Help	
Online Letter of Map Change		
What is a Letter of Map Change (LOMC)? A Letter of Map Change (LOMC) is a letter which reflects an official change to an effective Flood Insurance Rate Map (FIRM). LOMCS are issued in response to a request of FEMA to revise or amend its effective flood map to remove a property or reflect changed flooding conditions on the effective map. Read More	Sign In to Online LOMC Email Address Password (Forgot Password?)	
What is the Online LOMC site? The Online LOMC web application allows home owners or their designated representatives to easily request a Letter of Map Change (LOMC). Use this site if your property was inadvertently included in a flood zone, or if the addition of fill elevated your property so that it is above the flood zone. <u>Read More</u>	Sign In New User? Click here to Sign Up! All information is protected and encrypted from unauthorized disclosure	Customer Support Options
Warning Disclaimer: You are entering an Official United States Government System, which may be used only for authorized system without authority, or in excess of their authority, are subject to having all of their activities on this system monitored monitoring reveals possible evidence of criminal activity, system personnel may provide the evidence of such monitoring to Certain documents require a plug-in. To download plug-in for Adobe Acrobat Reader click here and/or NDHS FEMA.gov Privacy Policy Accessibility Site Help Contact Us	and recorded by system personnel. If such law enforcement officials.	



Application Status Page

Main page after log-in





Application Status Page: Customer Support

'E-mail Us' button: FEMAMapSpecialist@riskmapcds.com	FEMA Map Information eXchange (FMDX) * Denotes required field First Name:* Last Name:* City:*	
New Application Image: Show 10 metrics Image: Create Amendment Application Show 10 metrics Image: Create Revision Application Application ID metrics Image: Not sure? Image: Create Revision Application	State: AK Email (Optional): How did you learn about Live Chat (Optional): Subject:	sh 🕲 tion
Showing 0 to 0 of 0 entries Showing 0 to 0 of 0 entries Showing 0 to 0 of 0 entries Showing 0 to 0 of 0 entries	Chat Now FEMA's Privacy Policy <u>http://www.fema.gov/help/privacy.shtm</u>	00
FMIX Live Chat support will pop up in a new window	Done Solution Constant Constan	





Start a New Application







Incomplete Requests

- You must log into Online LOMC every month, open any incomplete LOMC requests, and save any incomplete LOMC requests to keep them active
- If you have not logged in and re-saved un-submitted LOMC applications for 30 days, Online LOMC will send you an email notice that your un-submitted application will be deleted in 14 days
- This does not apply to submitted applications





Time-out

- If you leave the Online LOMC screen for 25 minutes, a pop-up window will appear with a 5-minute warning that your session will time-out
- If you click on the warning before the 5 minutes are up, your session will be extended
- When time-out occurs, you will be logged out
- When your session times-out and you have not saved, you may lose unsaved information
- Time-out occurs after leaving Online LOMC idle for 30 minutes





Flood Zone Information

An Application ID is generated after your first save, or when you first click 'Continue'

Welcome, Lindsay Mackey LOMC Home Contact FMIX FAQ Help Comments Sign Out Online Letter of Map Change	'Contact FMIX',
LOMC Application	'FAQ', and 'Help' will
Application ID: None (Generated upon save) Amendment All (*) indicate a required field.	remain accessible
Flood Zone Information (Page 1 of 11) The Online LOMC web application is designed to assist requesters (community officials, individual property owners, and others) in gathering the information DHS-FEMA needs to determine whether property (parcels of land or structures) requires flood insurance. The information provided below will aid in determining	from each screen
the LOMC type and processing fee.	
Are you requesting that a flood determination be completed for: Structures on your property What are the dates of construction? A portion of land within the bounds of the property The entire legally recorded property A portion of land within the bounds of the property The entire legally recorded property Single structure Single lot Multiple structures Multiple lots 	Navigation buttons will appear at the bottom right hand corner of each screen
Cancel Save And Close Continue	



Flood Zone Information

- Enter the required information for the LOMC-targeted property, and click 'Continue'
- If a construction date is required, you will be prompted to select a month and year

	Online Letter of Map Change	
OMC Application		
Application ID: None (Generated upon save)	Amendment	All (*) indicate a required field.
Flood Zone Information (Page 1 of 11)		0
	assist requesters (community officials, individual property owners (parcels of land or structures) requires flood insurance. The inforn	
Flood Determination Details		
*Are you requesting that a flood determination	be completed for:	
 Structures on your property 	*What are the dates of construction?	
\odot A portion of land within the bounds of the pr	operty	
\odot The entire legally recorded property		
*Lot Type:		
Single structure		
Single lot		
Multiple structures		
 Multiple lots 		

Cancel

Save

Options will become available, depending on your answer to the questions



Continue

Save And Close

Community Information

	Online Letter of Map Change	
LOMC Application		
Application ID: 37189039309	Amendment	All (*) indicate a required field.
Community Information (Page 2 of 11)		0
Please select the Community Details and click "Add	Community". Repeat the step for each community and click	"Continue".
Community Details		
* State, District or Territory		
* County		
* Community	•	
Add Community		
	Previous Save	Save And Close Continue
Click 'Add Con	nmunity' after	
all information	has been	
entered, then c	continue	

- Enter the details for your property's community, then click 'Add Community'
- If you do not know your community, look up this information on the Map Service Center website (<u>www.msc.fema.gov</u>), click 'Help' to learn more



Community Information

You may edit or delete your community information at any time before final submission

	Onlin	e Letter of Map Change		
OMC Application				
Application ID: 37189039309		Amendment		All (*) indicate a required field.
Community Information (Page 2 of 11)				0
Please select the Community Details and Community Details * State, District or Territory * County * County * Community	click "Add Community". Re	peat the step for each community an	d click "Contir	nue".
State, District or Territory	County	Community	CID	Action
VA	Virginia Beach City	VIRGINIA BEACH, CITY OF	515531	Edit Delete







Property Address

- Add the address of the LOMC-targeted property
- Fill in the Lot, Block/Section and/or subdivision
- If you do not know this information, enter a property description in order to advance to the next screen

Click 'Add Property' after all information has been entered, then continue

plication ID: 37189039309	Amendment	All (*) indicate a required fie
operty Address (Page 3 of 11)		
	h you are requesting a LOMC. Next, enter the legal description of the on. If you are not sure of the legal description, type "unknown" in the property and click "Continue".	
Street Address of the Property		
* Address 1		
Address 2		
* City		
* State, District or Territory	•	
* ZIP Code		
Lot Block/Section Subdivision Property Description		
Add Property		
	Previous Save	Save And Close Continue



Fill Information

	Online Letter of Map Change	9
OMC Application		
Application ID: 37189039309	Amendment	All (*) indicate a required field.
Fill Information (Page 4 of fi)		3
construction practice of removing unsuitable e practice does not alter the existing (natural gra	xisting material (topsoil) and backfilling with select stru	und to or above the Base Flood Elevation (BFE). The common uctural material is not considered the placement of fill if the splaced before the date of the first National Flood Insurance grade.
Base Flood Elevation Details		Only appears if you
 Nas fill been placed on your property to Yes 	o raise ground that was previously below the E *When was fill placed?	select 'Yes' to the
© No		first question
*Will fill be placed on your property to ra	aise ground that is below the BFE?	
Yes	*When will fill be placed?	
© No		
	Previous	Save Save And Close Continue

- Applicants must confirm whether or not fill was placed on the property and provide the month and year fill was placed
- If fill has not been placed, applicants must confirm whether fill will be placed on the property in the future



Processing Fee Information

MC Application		
pplication ID: 37189039309	Amendment	All (*) indicate a required field
rocessing Fee Information (Page 6)	d f1)	
The LOMC Type and Processing Fee are your submission.	system generated based on your previous responses. The type and fee a	re subject to change upon FEMA's review of
_LOMC Туре		
 LOMA CLOMA LOMR-F CLOMR-F 	Depending on the r selection when star amendment reques	ting the
Processing Fee	type should already	/ be selected
 No Fee Required \$325.00 (Single lot/structure LOMF \$425.00 (Single lot/structure LOMF \$500.00 (Single lot/structure CLOM \$700.00 (Multiple lot/structure LOM \$800.00 (Multiple lot/structure LOM 	L-F) IA or CLOMR-F) R-F following a CLOMR-F, or multiple lot/structure CLOMA)	

Previous

Save

FEMA



The processing fee

entered the

amount is determined

based on responses

amendment request

There are no fees for

LOMA requests

Save And Close

Continue

Applicant Information

	Online Letter of Map Change
OMC Application	
Application ID: 37189039309	Amendment All (*) indicate a required field.
Applicant Information (Page	= 7 of 11)
	the person who is applying for a LOMC. The address entered should be the mailing address of the applicant, not the address of the unless both addresses are the same). The email address provided in the Contact Information section will be the primary means of and the applicant.
Applicant Name	
*Applicant Title	
*Last Name Mackey	Email Address will auto-
Mailing Address	populate with the address
*Address 1 Address 2	used during registration
*City	dood dannig registration
*State, District or Territory *ZIP Code	
ZIP Code	
-Contact Information	
Email Address	Thomas.jefferson@yahoo.com
Company	
*Phone (ex.: 555-555-5555)	

- Enter the information of the person with whom FEMA may contact for questions
- Enter the mailing address of the applicant – it does not have to match the LOMC property
- You can always update the name and email address from the 'Update Profile' button on the 'Application Status' page



Amendment Review Page

- Summary of all the information entered
- At the bottom of the screen, you have the option to print
- If information entered is not correct, select the 'Previous' button at the bottom right of the page to go back and edit the information

	Online Letter of Map Change	
OMC Application		
Application ID: 37189039309	Amendment	All (*) indicate a required field.
Amendment Review (Page 8 of 11)		Ø
The following is a summary of your LOMC Reque corresponding page and make changes.	st. Please ensure your responses are accurate. If changes are	needed, please click "Previous" to navigate to the
Property Information Form		
Letter of Map Amendment Type: LOMA		
Fill Section		
Has fill been placed on your property to raise g	round that was previously below the BFE? No	
When was fill placed?		
Will fill be placed on your property to raise grou	nd that is below the BFE? No	
When will fill be placed?		

Street Address of Property

Address	Legal Description	
	Lot: XXX	
	Block/Section: 12	
123 Main St. Virginia Beach, VA 23451	Subdivision: 7	
	Property Description: Condo	

Legal Description of Property		
	Requesting that a flood zone determination be completed for: Structures on your property	
	Date of Construction: 09/2013	
	Lot Type: Single structure	
	Number of structures:	



Additional Forms

		Online Letter of Map Change	
	LOMC Application		
	Application ID: 37189039309	Amendment	All (*) indicate a required field.
	Additional Form(s) (Page 9 of 11)		2
Access the	If your property or structure is clearly outside o aware, by not submitting this form the processi	f a Special Flood Hazard Area, you may not have to submit the Eleval ng of your request may delayed. (<u>Need Help?</u>)	tion Form or Elevation Certificate. Please be
Elevation Form here	Should you need to provide an Elevation form	or Elevation Certificate, please click the corresponding link to access	and download the <u>Elevation Form</u>
			Previous Continue

- Most LOMC requests require an Elevation Form
- Elevation Forms must be certified by a licensed engineer or surveyor
- You will not be required to upload this document in order to submit a LOMC request, however, if FEMA requests an Elevation Form after you submit the LOMC request, it may delay the determination
- An Elevation Certificate may be submitted in lieu of the Elevation Form





Supporting Documents and Upload

- You must select both:
 - Tax assessors map or other suitable map document;
 - Copy of Property Deed OR Subdivision Plat Map
- If you plan to submit the Elevation Form/Certificate at this time, select 'Form 2 – Elevation Form'
- Select 'Upload' to attach the scanned documents
- Other supporting documents may also be uploaded

	Online Letter of Map Change	
IC Application		
lication ID: 37189039309	Amendment	All (*) indicate a required t
pporting Documents and Upload (Page 10 of	r 11)	
Deed (with recordation data and stamp of the R	ap or other suitable map document. In addition, please s Recorder's Office) OR a Copy of the Subdivision Plat Map tional supporting documents may aid in the application p continue the LOMC application process.	o for property (with recordation data and stamp
*Supporting Documents		
Copy of the effective FIRM panel on whi	ich the structure and/or property location has been accura	ately plotted
Copy of the Subdivision Plat Map for pro	operty (with recordation data and stamp of the Recorder's	Office)
Copy of the Property Deed (with recordat	tion data and stamp of the Recorder's Office)	
Tax Assessor's Map or other suitable map	o document	
Form 2 - Elevation Form		
Form 3 - Community Adknowledgment F	orm (required for CLOMR-F, LOMR-F, or LOMAs with a str	ructure in the floodway)
Documented ESA compliance (required	for CLOMR-F) (Need Help?)	
A metes and bounds description and ma (required when a portion of the property	ap of the area to be removed, certified by a licensed land is requested)	surveyor or registered professional engineer
Additional Supporting Data		
-*Upload Supporting Documents		
Upload all supporting documents. Please retain	ain a copy of all submitted documents for your records.	
DHS-FEMA encourages the submission of all DHS-FEMA's Digital Vision and also may faci	required data in a digital format (e.g. scanned and imag ilitate the processing of your request.	ges). Digital submissions help to further
	essing delays. For additional information regarding this fo //www.fema.gov/plan/prevent/fhm/dl_mt-1.shtm	orm, including where to obtain supporting
Click "Upload" to add supporting documents.		
	(e.g. oversized map) Click here	



Supporting Documents and Upload

		Online Letter of Map Change		
	LOMC Application			
	Application ID: 37189039309	Amendment	All (*) indicate a required field.	
	Supporting Documents and Upload (Fage	10 of 11)	0	
	Please ensure your uploaded suppo Assessor's map or other suitable ma "Tax Assessor's Map or other suitable	ole map document" is a required field.	or a copy of the Property Deed and the Tax	If you do not
Upload the	Deed (with recordation data and stamp of th	s Map or other suitable map document. In addition, please se he Recorder's Office) OR a Copy of the Subdivision Plat Map t dditional supporting documents may aid in the application pr to continue the LOMC application process.	for property (with recordation data and stamp	check all of the
	*Supporting Documents			necessary
required	Copy of the effective FIRM panel on	which the structure and/or property location has been accurat	ely plotted	supporting
information. If		property (with recordation data and stamp of the Recorder's C	Office)	
	Copy of the Property Deed (with reco	rdation data and stamp of the Recorder's Office) map document		documents, this
additional	Form 2 - Elevation Form			error message
information is	Form 3 - Community Advnowledgmer Documented ESA compliance (required)	nt Form (required for CLOMR-F, LOMR-F, or LOMAs with a stru	ucture in the floodway)	U
		map of the area to be removed, certified by a licensed land s	surveyor or registered professional engineer	displays
needed, you will	Additional Supporting Data	ny is requested.		
receive an email	*Upload Supporting Documents			
from a FEMA		retain a copy of all submitted documents for your records.		
_	DHS-FEMA encourages the submission of DHS-FEMA's Digital Vision and also may	all required data in a digital format (e.g. scanned and image facilitate the processing of your request.	es). Digital submissions help to further	
representative		ocessing delays. For additional information regarding this for ttp://www.fema.gov/plan/prevent/fhm/dl_mt-1.shtm	m, including where to obtain supporting	
	Click "Upload" to add supporting docume	nts.		

Is your physical document too large to scan? (e.g. oversized map) Click here





Upload Supporting Documents

	Online Letter of Map Change	
LOMC Application		
Application ID: 37189039309	Amendment	All (*) indicate a required field.
Supporting Documents and Upload (Page 10) of 11)	0
Deed (with recordation data and stamp of the	Map or other suitable map document. In addition, please sele Recorder's Office) OR a Copy of the Subdivision Plat Map fo ditional supporting documents may aid in the application pro- o continue the LOMC application process.	r property (with recordation data and stamp
*Supporting Documents		
	Online Letter of Map Change	
LOMC Application Application ID: 37204944651	Amendment	All (*) indicate a required field.
Upload Supporting Documents (Page 10 of	11)	0
	on to identify your file(s) for future reference. Click "Upload" to To delete or review a list of your uploads, click "Back to Sup	
*Select file to upload: Browse_ No file *Description	e selected.	
Upload		
		< Back to Supporting Documents
Click "Upload" to add supporting documen Is your physical document too large to scan		
Upload		

- Collect (or fill out) the required supporting documents
- Scan and save them to your computer
- Selecting 'Upload' will allow you to search for the scanned supporting documents on your computer and attach them to the application
- You may upload all your supporting documents here



Upload Supporting Documents

IC Application			
olication ID: 37189039309	Amendment	All (*) indicate a required fie	ald.
oad Supporting Documents (Fage 10 of 11)			?
/our file has been uploaded successfully.			
Please browse to your file. Add a description	to identify your file(s) for future reference. Click "Uplo		
ne previous page.		lick "Back to Supporting Documents" to navigate to	
Repeat the steps to add/upload additional do the previous page. Relect file to upload: Browse_ No file se Rescription		dick "Back to Supporting Documents" to navigate to	
he previous page. elect file to upload: Browse_ No file se		Hok "Back to Supporting Documents" to navigate to	
elect file to upload: Browse_ No file se escription Upload		Blok "Back to Supporting Documents" to navigate to	

FEMA

After uploading documents, select 'Back to Supporting Documents' to continue



Certify

- Penalty clause
- Certify the information is correct to the best of your knowledge
- You cannot edit the information after you 'Submit Application'
- Select 'Submit Application' when ready to initiate your LOMC request, or click 'Previous' to edit the information

FEMA

Us Ho the ap your email for FEMA correspondence

Online Let	ter of Map Change			
-OMC Application				
Application ID: 37189039309	nendment	All (*) indicate a required field.		
Certify (Page 11 of 11)		0		
PENALTY CLAUSE: All data and documents supporting this request are bei application and any required documents submitted in support of this request be punishable by fine or imprisonment under Title 18 of the United Stated Co	are correct to the best of my kn			
* I, Lindsay Mackey, certify that I have provided truthful info viewed on the Online LOMC home page and I understand th correspondence.				
Signature Date: 09/13/2013				
Previo	ous Save S	Save And Close Submit Application		
Jse the Online LOMC				
Homepage to check	Sele	ecting 'Submit		
he status of your	Арр	lication' will		
application, as well as	offic	officially submit your		
our email for FEMA	LON	MC request to		

FEMA

Making a Payment

	Online Letter of Map Change		
LOMC Application			
Application ID: 35567214333	Amendment	All (*) indicate a required field.	
Payment Information (Page 1 of 2)		0	
	eck information in the fields provided. Once all of the fields are completed, cliu nent will not be submitted until you review your payment details and click "Ma		
Payment Total			Payment must be made
Application Fee: \$500.00			by a credit card or
Payment Information			electronic check (E-
*Select Payment Method			
 Credit Card 			Check)
C E-Check			oncony
*Credit Card Type	Visa		
*Credit Card Number	422222222222		Once all fields are
*Expiration Date (e.g.: YYYY-MM)	2013-06		completed alighthe
*First Name	G		completed, click the
*Last Name	В		Payment Confirmation'
*Billing Address 1	45 Oglethorpe Way		<u> </u>
Billing Address 2			button to confirm payment
*City	oglethorpe		
*State, District or Territory	GA - Georgia		information
*ZIP Code	31401		
		Previous Payment Confirmation	



Risk

Increasing Resilience Together

Ρ

Payment Confirmation

74	Revision	All (*) indicate a required fiel
Page 2 of 2)		(
on below will begin the payr	nent approval process. When payment is approved, a Case Number wil	I be generated and the application
	Click the 'Make F	Pavment'
Risk		•
	button to begin th	าย
	C C	
	payment approva	al 🛛
12345 Main street	nrocess	
	p100033	
Fairfax		
y: VA		
00001		
	Page 2 of 2) ment details. If edits are nee on below will begin the payn MA for review. Note: Please of it Card 50.00 Risk MAP American Express0005 2016-06 12345 Main street Fairfax y: VA	Page 2 or 2) Page 2 or 2) ment details. If edits are needed, please use the Previous button to return to the Payment Information on below will begin the payment approval process. When payment is approved, a Case Number will A for review. Note: Please do not close the window or click the Back button on your browser after cl att Card 50.00

- Review payment details to ensure information accuracy. To make changes to your payment information, select the 'Previous' button
- If payment is submitted by E-Check, a case number will not be immediately generated
- Once the payment is processed, a case number will be generated and FEMA will begin reviewing the request



Payment Confirmation: Refunds

- If an overpayment is made and a refund is required, please note that refunds cannot be processed directly through Online LOMC
- You will be contacted by a FEMA representative who will work with you through the refund process
- Refunds may be processed by sending a paper check





Project Submission Details

After you generate a project, you will get a Case Number (different than an Application ID)

https://pod51035. outlook.com /owa/#viewmodel=	=_y.\$EF&ItemID=AAMkADhhNWZmYzgzLWQwY2ItNGRhZ51iZWExLTcz	YzZiNWI2MmE3OQBGAAAAAABDeP.	1			
Amendment Project is Created	l with Project Number = 13-04-0189A 🗙 DELETE 🗲 REPLY 🕊 REPL ds.com	Confirm no-repl			••••	<u>m</u>
Bing Maps		+ Get more apps	<			
determine if the requested property is lo Flood Insurance Program (NFIP) map for The Case Number assigned to your requ Court. Your Online LOMC Application ID was 35	Department of Homeland Security's Federal Emergency M ocated within an identified Special Flood Hazard Area on t r: PINEVILLE, TOWN OF, Mecklenburg County, NC. uest is 13-04-0189A, and the Project ID is LOT 23-27, BLOC 5503692379. and will contact you if additional information is required to	the applicable National CK A, N - 23 Pine Crown				
You may obtain project status informatio	we will issue a final determination letter within 30-60 days on from MIP via the Online LOMC homepage. To return to link into the address bar of your browser:		n Franklin LOMC Home	Contact FMIX FAQ	Help Comr	FEMA
https://mip006d.msc.fema.gov/femaport Inquiries concerning the status of your m free at (877) 336-2627 (817-FEMA-MAP)			f Map Change		All (*) indicate a	a required field.
		ase Number 13-03-011				
nto Online	You will receive a confirmation e-ma with your registered e-r					LOMC

Log back into Online LOMC to view your application's status

OK



Application Status Page

		Online Lett	er of Map Change			
New Application	Show 10 v entries					Refresh 😂
 Create Amendment Application Create Revision Application Not sure? 	Application ID	Property Descrip /Project Identifi		FEMA Case Created ≎ Date	Status 🗘	Action
Customer Support 😵	R35455953169	305-315 Atlar Avenue, Virginia B VA			NOT SUBMITTED	Continue Delete
	R35471863342 Rose		munity 13-03-0307P	06/06/2013	IN PROGRESS	Upload/Pay
Call Us 877-FEMA MAP	35487744999	40 Upper Lake F	Road 13-02-0006A	06/06/2013	IN PROGRESS	Upload
E-Mail Us	<u>35503692379</u>	23 Pine Crown	Court 13-04-0189A	06/06/2013	COMPLETE	Pay
	Showing 1 to 4 of 4 ent	tries				00
Hours of Operation	Hours of Operation Hours of Oper					
a LOMC	nue or revie request, c cation ID li	ew Nug-in lick racy Pol	submitted vi Paper MT-2 not display	a Online	e LOMC.	



Application Status Page: Status Column

ew Application 🕜	Show 10 🔽 entries					Refresh 🔽
Create Amendment Application Create Revision Application Not sure?	Application ID	Property Description /Project Identifier	FEMA Case Number ≎	FEMA Case Created ≎ Date	Status 0	Action
Customer Support	R35455953169	305-315 Atlantic Avenue, Virginia Beach, VA			NOT SUBMITTED	Continue Delete
	R35471863342	Rosewood Community Park	13-03-0307P	06/06/2013	IN PROGRESS	Upload/Pay
Call Us 877-FEMA MAP	<u>35487744999</u>	40 Upper Lake Road	13-02-0006A	06/06/2013		Upload
E-Mail Us	<u>35503692379</u>	23 Pine Crown Court	13-04-0189A	06/06/2013	COMPLETE	Pay
Hours of Operation Certain document		ownload plug-in for Adobe		ck here and/or Mic	crosoft Word click	C
	DHS FEMA.	gov Privacy Policy Acce			umn will tus of all	display



Increasing Resilience Together

Application Status Page: Status Types

Several types of 'Status' may display:

- Not Submitted Application has been started, but is not yet submitted to FEMA
- Complete Application has been submitted, reviewed by FEMA and a Determination, Violation letter, or other response was issued
- In Progress Application has been submitted, and is under review by FEMA
- Removed Application was not submitted to FEMA and was removed from Online LOMC after 34 days of inactivity





Application Status Page: Action Column





Application Status Page: Action Types

Types of 'Actions' that may display:

- **Continue** If you saved an Online LOMC application without submitting it, you may go back in and continue to complete the application.
- **Delete** You may delete an incomplete application prior to submitting it. Deleting will remove the application from Online LOMC.
- Upload/Pay If additional data, documentation, and fees are required to complete the Online LOMC application, "Upload and Pay" will be displayed. You will also be notified by Email that additional action is required.
- **Pay** If an additional fee is required to complete the application, "Pay" will be displayed. You will also be notified by Email.
- **Upload** If additional information is required to complete the application, "Upload" will be displayed. You will also be notified by Email.
- View Detail For all Online LOMC applications that have been submitted and adjudicated by FEMA, you can view a summary of the results and the Letter of Final Determination.
- For any of these actions, click the link to complete the action.





Application ID on Status Page

ONLINE TAR	Welco	me, Lindsay Mackey LOMC		Contact FMI	X FAQ Helf		e infor	nmary mation	١
		Online Letter of M	lap Change			you s		lieu	
New Application	Show 10 • entrie	s		_	Online Letter of	Map Change			
Sector Amendment Application			LOMC Application						
Create Revision Application	Application ID 🔺	Property Description /Project Identifier	Application ID: 37189039309		Amend	lment		All (*) indicate a required	d field.
Not sure?	R37157209538	123 Main St. LOMR	Summary of Supporting Doc	cuments					
Customer Support		Application	Please use the back button on	your browser or select t	he 'Close' button at the bottor	n of this screen to return to	o the Online LOMC hom	e page.	
	R37173146258	5678 Mayberry Rd	General Information						
Call Us	<u>371890,9309</u>	123 Main St.	LOMC Type F	EMA Case Number 13-03-0384A	Projected Due Date/Com 11/12/2013		Submitted Inform	mation Submitted View Details	
877-FEMA MAP	Showing 1 to 3 of 3 ent	ries							
E-Mail Us			Community Informatio	n					
@ E-man Os			Community ID 515531		nmunity Name IA BEACH, CITY OF	County Name Virginia Beach City	State VA	Region 3	
(4 1) Chat Closed		-							
	nnligatio		Documentation						
Click an A	Applicatio	n	File Nar Additional E		Description Additional Suppo		Date Uplo: 09/13/2013 2:		
ID to oper	n a summ	narv	Showing 1 to 1 of 1 entr			5		00	
· · · ·		g-in for Adobe							
of your Ap	plication	Policy Acces							
and Supp	orting	y Policy Acces	View th		onortin	A		Close	
				-	-	-			
Documen	ts		Docum	ents v	ou up/	loadeo			



Ρ

Increasing Resilience Together

Action Type: Upload

Selecting 'Upload' from the Application Status Page displays this screen where you may upload additional documents

Select the 'Upload' button to upload additional documents FEMA has requested

Application	n ID: 2473937692	1	An	nendment			All (*) indicate a r	equired
Summary	of Supporting	Documents						
Docume		tom of this page in ord	nts by clicking "Upload" in the l der to transfer your digital docu					e
Gene	ral Informatio				-			1
	LOMC Type	FEMA Case Numl 13-03-0296A		e/Completion Date 3/2013		ubmitted 4/2013	Information Submitted View Details	
	Communit 51552		Community Name FAIRFAX COUNTY *	County	Name County	State VA	Region 3	
Docu	imentation				Sele	ect 'S	ubmit	
E	File Nam	ne	Description	Pescription		Documentation		
	mappanel	lid.gif	Map Panel ID	tap Panel ID 09/0				
s	Showing 1 to 1 of 1	l entries			uplo	ad is	complet	е
					5.12.10			-



Action Type: Upload/Pay

 Selecting
 'Upload/Pay' from the Application Status
 Page displays this
 screen where you may
 upload additional
 documents and pay

 The order you upload and pay does not matter

			Welcome, Br	idgette Brinkmann 🛛 L	OMC Home	Contact FMIX	FAQ F	lelp Comments	Sign O
			Online Lette	r of Map Change)				
OMC Appli	cation								
Application Id: R3	326174357	4	Re	vision			All	(🔿 indicate a requ	ired field.
Summary of S	upporting	Documents							0
	orting docum	ents. Additional Payr	der to transfer your digital docum nent is also required, click Pay t			ill result in an	unsuccessfu	I submission of	
LOM	С Туре	FEMA Case Num	ber Projected Due Date/	Completion Date	Date Subr	nitted	Information S	Submitted	
LC	MR-F	13-03-0296A	11/03/	2013	09/04/2	013	View D	<u>letails</u>	
Commun									
	Community 51552		Community Name FAIRFAX COUNTY *	County Nar Fairfax Co	0000	State VA	н	3	
Documer	itation	01			• •			ist als	0
	File Nan	1000	Description	S	elec	t the	e 'Pa	av'	
	mappanelid.gif Map Panel ID								
	Showing 1 to 1 of 1 entries				button to process the				
Showin	ng 1 to 1 of 1								





Additional Features of Online LOMC

The following slides detail additional features available in Online LOMC





Application Status Page: Update Profile

Click 'Update Profile' at the top of the Application Status Page to update your profile

ONLINET					Update Profile	?
	Weid	come, Lindsay Mackey LON Online Letter of		Profile Contact I	Password Requirements Alphanumeric Minimum 8 characters in length At least one number (0123456789) and one special character from the following: 1 @ # \$ % ^ & * ()_= = + ~ < > Must be different from the last 6 passwords 	
New Application	Show 10 • entr	ies			Account Information	
Create Amendment Application Create Revision Application Not sure?	Application ID 🔺	Property Description /Project Identifier	FEMA Case Number	FEMA Case Created ≎ Date	First Name Lindsay	
	R37157209538	123 Main St. LOMR Application			New Password	
Customer Support	R37173146258	5678 Mayberry Rd			Confirm Password Email Address	
Call Us 877-FEMA MAP	37189039309 Showing 1 to 3 of 3 e	123 Main St.	13-03-0384A	09/13/2013		
E-Mail Us	Showing 1 to 5 or 5 e	andres		_	Challenge Questions	
(# 3) Chat Classed					Challenge Question #1 Answer #1	
Chat Closed Hours of Operation					What city were you born in? • Challenge Question #2 Answer #2	
					What is your astrological sign?	
Certain documents	require a plug-in. To	download plug-in for Adol	be Acrobat Reader	click here and/or	Challenge Question #3 Answer #3 What is your favorite game or sport? ******** ********* ********* ******** ********* ******** ******** ******** ******** ******** ********* ******** ********* ******** ******** ******** ******** ******** ******** ********* *************** ************************************	
	DHS FEM	IA.gov Privacy Policy Acc	essibility Site Help	Contact Us		
					Cancel Update Profile	



Increasing Resilience Togethe

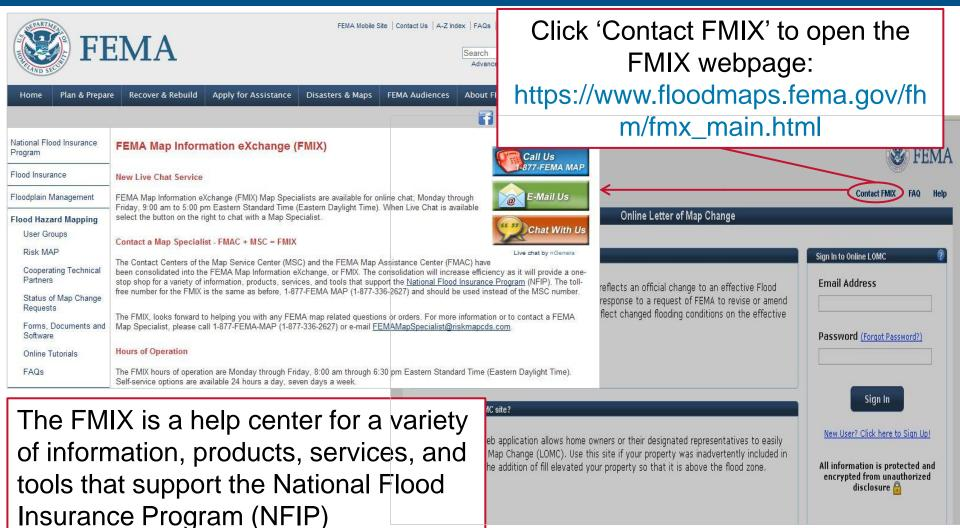
Customer Support: Three Options

LOMC	Contact FMIX FAQ Help	
Online Letter of Map Change		
What is a Letter of Map Change (LOMC)? A Letter of Map Change (LOMC) is a letter which reflects an official change to an effective Flood Insurance Rate Map (FIRM). LOMCS are issued in response to a request of FEMA to revise or amend its effective flood map to remove a property or reflect changed flooding conditions on the effective map. Read More What is the Online LOMC site? The Online LOMC web application allows home owners or their designated representatives to easily request a Letter of Map Change (LOMC). Use this site if your property was inadvertently included in a flood zone, or if the addition of fill elevated your property so that it is above the flood zone. Read More	Sign In to Online LOMC Email Address Password (Forgot Password?) Sign In New User? Click here to Sign Up! All information is protected and encrypted from unauthorized disclosure 1	Three links are available if you need assistance completing the application: FAQ Help
<u>Warning Disclaimer</u> : You are entering an Official United States Government System, which may be used only for authorized p system without authority, or in excess of their authority, are subject to having all of their activities on this system monitored monitoring reveals possible evidence of criminal activity, system personnel may provide the evidence of such monitoring to Certain documents require a plug-in. To download plug-in for Adobe Acrobat Reader click here and/or N	and recorded by system personnel. If such law enforcement officials.	FMIX (FEMA Map Information eXchange)
DHS FEMA.gov Privacy Policy Accessibility Site Help Contact Us		C /



Increasing Resilience Together

Customer Support: Contact FMIX

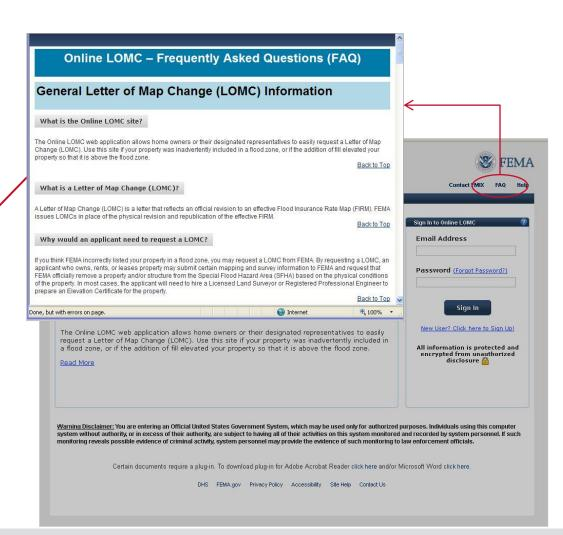




Customer Support: FAQ

Click the FAQ link in the top right-hand corner of each page, a separate window will open containing Frequently Asked Questions

FAQ opens in a separate window, with information displayed categorically

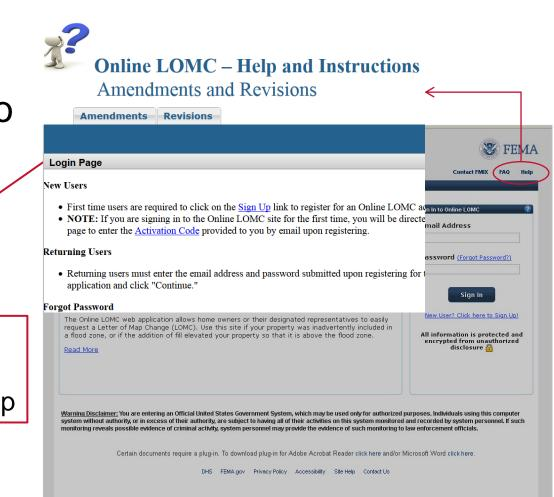




Customer Support: Help

Click the Help link in the top right-hand corner of each page to open a separate instructions window

Help opens in a separate window, with information organized by submission step





Question Marks?

ONLINET.						
LOWC		Create an Applicat	ion			
		Not sure of the type of LOMC you want to submit? Use the table below to determine what type of application you should complete.				
		Table: Whicl	h Application Should I Cho	oose?		
New Application	Show 1	Description	Amendment Application	Revision Application		
Create Amendment Application Create Revision Application Not sure?	Appl	Typically for Who?	Homeowners, Property owners, Financial Lenders, Community Developers and Officials	Engineers, Surveyors, Community Developers and Officials		
Customer Support	R332	What Does the Application Entail?	Pertains to a small area of high ground (a property or structure) located within a Special Flood Hazard Area (SFHA)	Involves requesting revisions to effective Flood Insurance Study (FIS) reports, Flood Insurance Rate Maps (FIRMs), or Flood Boundary and Floodway Maps (FBFMs)		
Call Us 877-FEMA MAP	R291 Showing	1 to 2 of 2 entries	Letter of Map Amendment (LOMA) – A letter from DHS-FEMA stating that an existing structure or parcel of land	 Letter of Map Revision (LOMR) – A letter from FEMA officially revising the current FIRM to show the changes to floodplains, regulatory floodway, or flood elevations. LOMRs are generally 		
E-Mail Us Chat With Us Hours of Operation						
Certain documen	ts require a		plug-in for Adobe Acrobat Reader click here rivacy Policy Accessibility Site Help Contac			

- Click on any question mark symbol for more information
- Opens the Help instructions, jumping you to the right section





Online Letter of Map Change	Contact FMIX FAQ Help	
What is a Letter of Map Change (LOMC)? A Letter of Map Change (LOMC) is a letter which reflects an official change to an effective Flood Insurance Rate Map (FIRM). LOMCS are issued in response to a request of FEMA to revise or amend its effective flood map to remove a property or reflect changed flooding conditions on the effective map. Read More What is the Online LOMC site? The Online LOMC web application allows home owners or their designated representatives to easily request a Letter of Map Change (LOMC). Use this site if your property was inadvertently included in a flood zone, or if the addition of fill elevated your property so that it is above the flood zone. Read More	Sign In to Online LOMC Email Address Password (Forqot Password?) Sign In New User? Click here to Sign Up! All information is protected and encrypted from unauthorized disclosure	If you forget your password, you may reset it by clicking 'Forgot Password'
<u>Warning Disclaimer</u> : You are entering an Official United States Government System, which may be used only for authorized pur system without authority, or in excess of their authority, are subject to having all of their activities on this system monitored an monitoring reveals possible evidence of criminal activity, system personnel may provide the evidence of such monitoring to law	nd recorded by system personnel. If such	raconora
Certain documents require a plug-in. To download plug-in for Adobe Acrobat Reader click here and/or Mic DHS FEMA.gov Privacy Policy Accessibility Site Help Contact Us	crosoft Word click here.	



Risk

Increasing Resilience Together

P

ONLINE LOMC			FEMA
		Contact FMIX	FAQ Help
	Online Letter of Map Change		
	Password Reset 🔗		
	Enter the email address you provided when creating your Online LOMC account and click "Continue". Email Address Continue Cancel		
	Adobe Acrobat Reader required to view certain documents. Click here to download plug-in	S	
	DHS FEMA.gov Privacy Policy Terms of Use Accessibility Site Help Site Map Contact U	8	

- Enter the email address you used to register and click 'Continue'
- If you don't remember what email address you registered with, contact the FMIX for Customer Support





S FEMA
writact FMIX FAQ Help
Contact FMIX FAQ Help Contact FMIX FAQ Help Contine Letter of Map Change Password Reset Password Reset Provide the exact answer to the following challenge question you answered upon creating your Online LOMC account. Next, enter your new password into the "Change Password" field. Re-type your new password correctly in the "Confirm Password" field and click "Reset". Note: You must enter password that is different from the last 6 passwords.
Challenge Question: What is your father middle name? Answer Change Password Confirm Password Reset Cancel



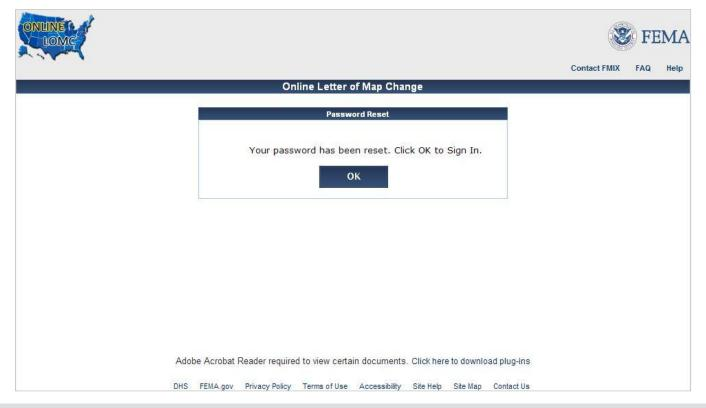
Password Reset Errors

- You must enter a password that is different from the previous 6 passwords used in the Online LOMC
- Password must be at least 8 characters long and have at least 1 number (0123456789) and 1 symbol (! <> @ # \$ % ^ & * () _ = + ~)

 		Contact FMIX	FAQ
Online	Letter of Map Change		
	Password Reset 🔗		
A Please fix the fo	llowing errors:		
The Answer you enter	ered was invalid.		
question you answere account. Next, enter Password" field. Re-ty	swer to the following challenge ed upon creating your Online LOMC your new password into the "Change ype your new password correctly in		
Note: You must enter last 6 passwords.	d" field and click "Reset". r password that is different from the		
Challenge Question:	What is the nickname of your sibling?		
Answer	john		
Change Password			
Confirm Password			



Once you have registered a new password, return to the Log-in screen and sign in with your updated information





Resources

For more information on flood insurance, LOMCs, and the Online LOMC, please visit these additional resources:

- o Online LOMC fema.gov webpage
- o Online LOMC FAQ
- o Online LOMC Fact Sheet
- o Amendments and Revisions webpage

 <u>FloodSmart</u> – Official site of the National Flood Insurance Program

